
The City of Greeley Control Network

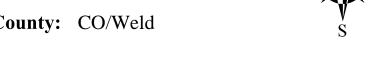


GIS Reference No: 23

Pin ID: Unknown

Cap ID: 28

State/County: CO/Weld



Horizontal Datum -NAD83/92 - HARN (High Accuracy Reference Network) Based (SPCS) State Plane Coordinate System Colorado North Zone 0501 US Survey Feet Ellipsoid GRS 80 - (Geodetic Referenc System of 1980)

NAVD 88 - (North American Vertical Datum of 1988) Vertical Datum -

Surveyed Location & Height - US Feet (Adjusted)

NAVD88 Elev: 4,994.86

NAVD29 Elev: 4,991.82

Northing 83 Feet: ----

Easting 83 Feet: ----

GIS Map Position -

(GIS position values for X, Y and Lat, Long are derived from desktop mapping product; they do not guarantee accuracy and should not be used for engineering purposes.)

GIS X Coordinate: 3,168,579.11

GIS Y Coordinate: 1,391,554.17

Latitude: 40d24'23.9"N Longitude: 104d53'40.73"W

Scale: 1 inch equals 300 feet

Dates -

Date of Install: 00/01/2002 Date of Survey: 00/23/2002

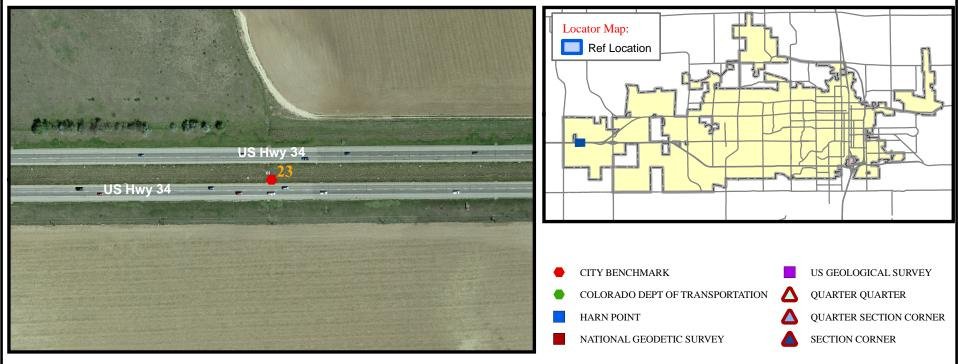
Date of Recovery: 00/23/2002

Types -

Monument Type: Aluminum 3 1/4" Disk **Benchmark Type:** City Benchmark

NGVD 29 to NAVD 88 Conversion -

Scale Factor: 0.999960537 **Combined Factor:** 0.999721684 Convergence: 0 23' 28.09861"



Contact: ------ The City of Greeley GIS Program, 1010 6th St, Greeley, CO 80631, (970) 350-9787

Description: Located in the median of the US Hwy 34 1330ft east from the entrance to salvage yard. 76ft north of south side utility pole.

Publication Date: 1/24/2007 12:00:00 AM

Information contained on this document remains the property of the City of Greeley. Copying any portion of this map without the written permission of the City of Greeley is strictly prohibited