



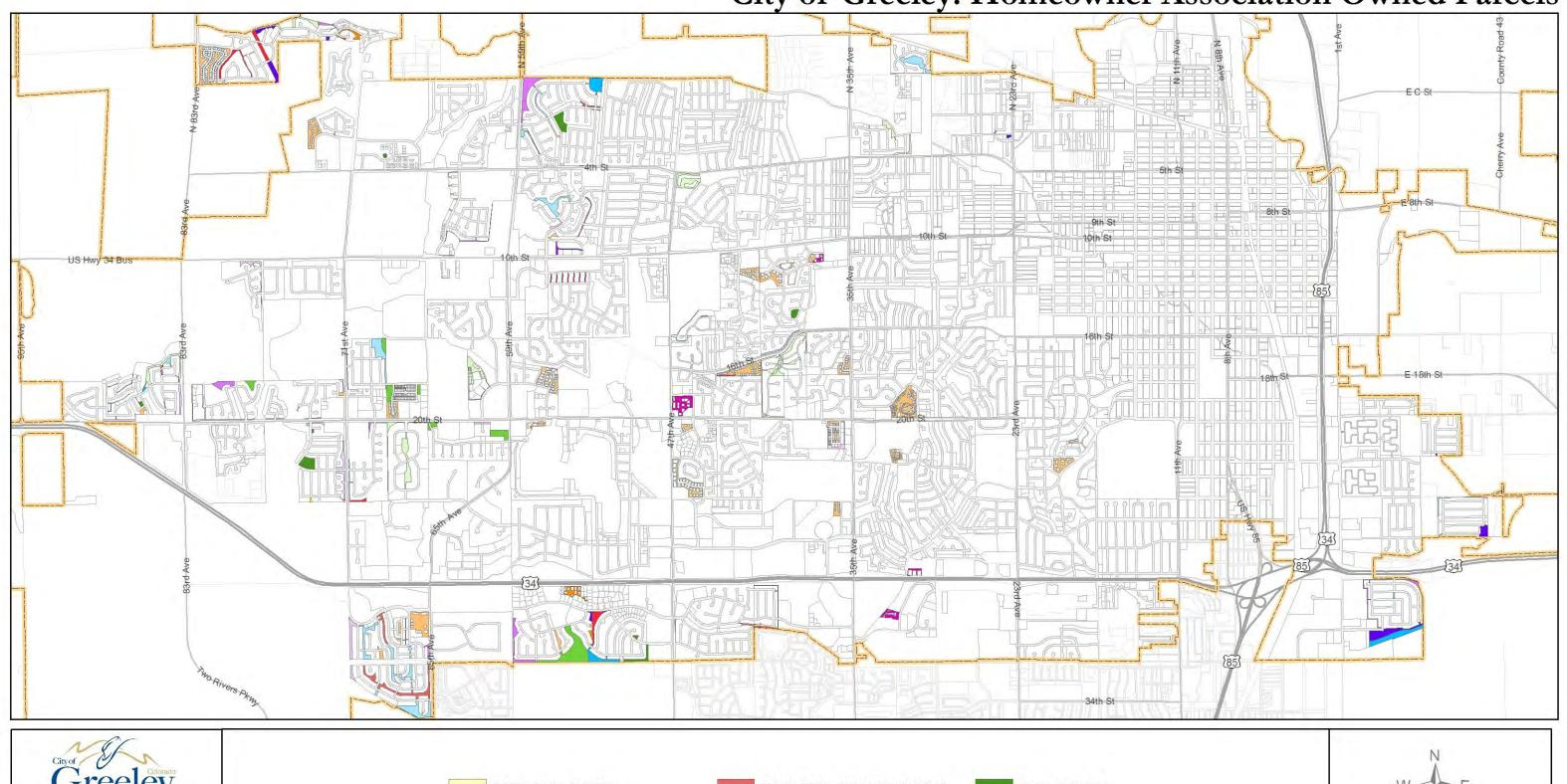


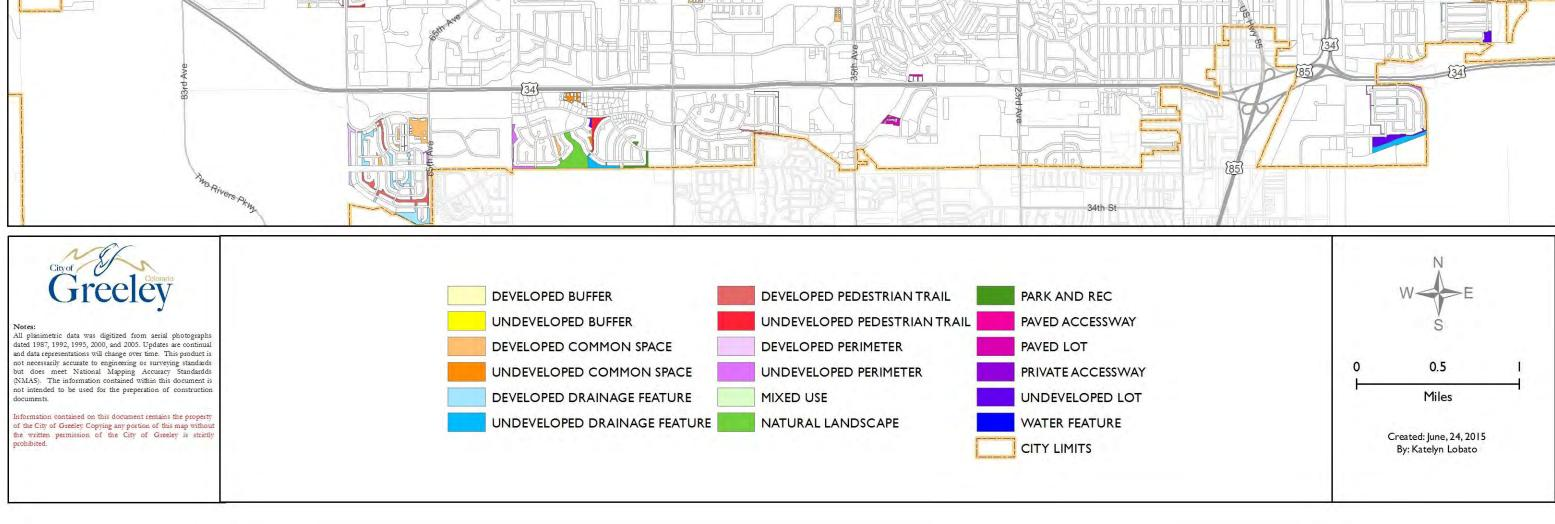




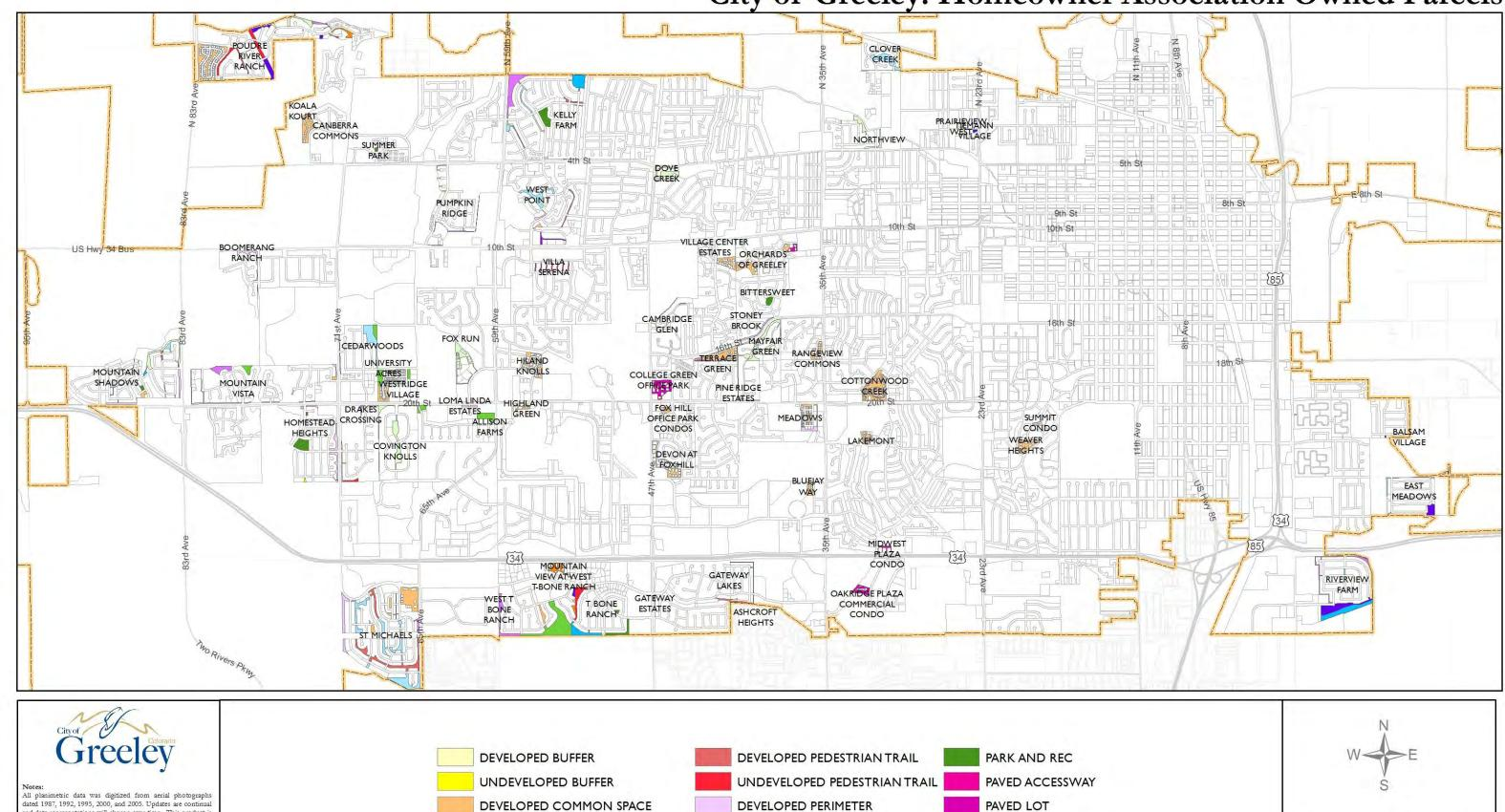
# Homeowner Association Land Use Analysis by Subdivision

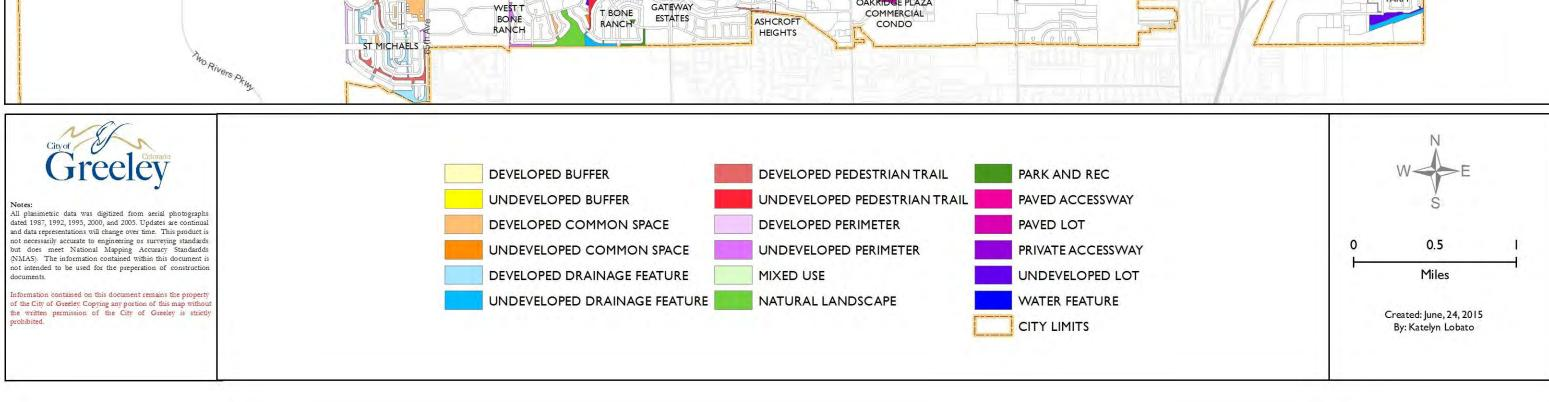
City of Greeley: Homeowner Association Owned Parcels



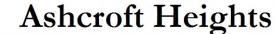


City of Greeley: Homeowner Association Owned Parcels

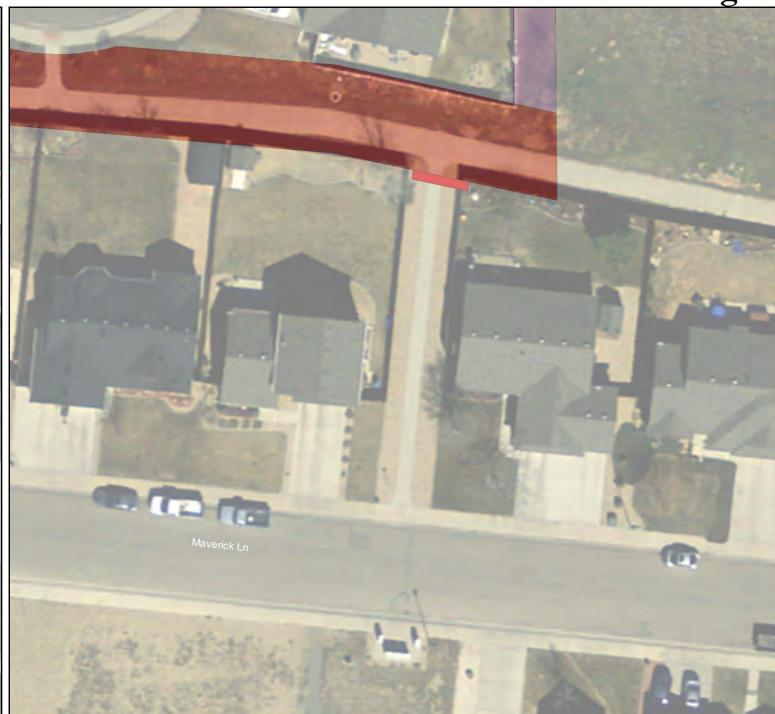




Ashcroft Heights Homeowners Association











Notes


All planimetric data was digitized from aerial photographs dated 1987, 1992, 1995, 2000, and 2005. Updates are continual and data representations will change over time. This product is not necessarily accurate to engineering or surveying standards but does meet National Mapping Accuracy Standards (NMAS). The information contained within this document is not intended to be used for the preperation of construction documents.





## Balsam Village 2 Filing Homeowners Association

# Balsam Village




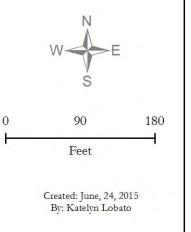




Notes

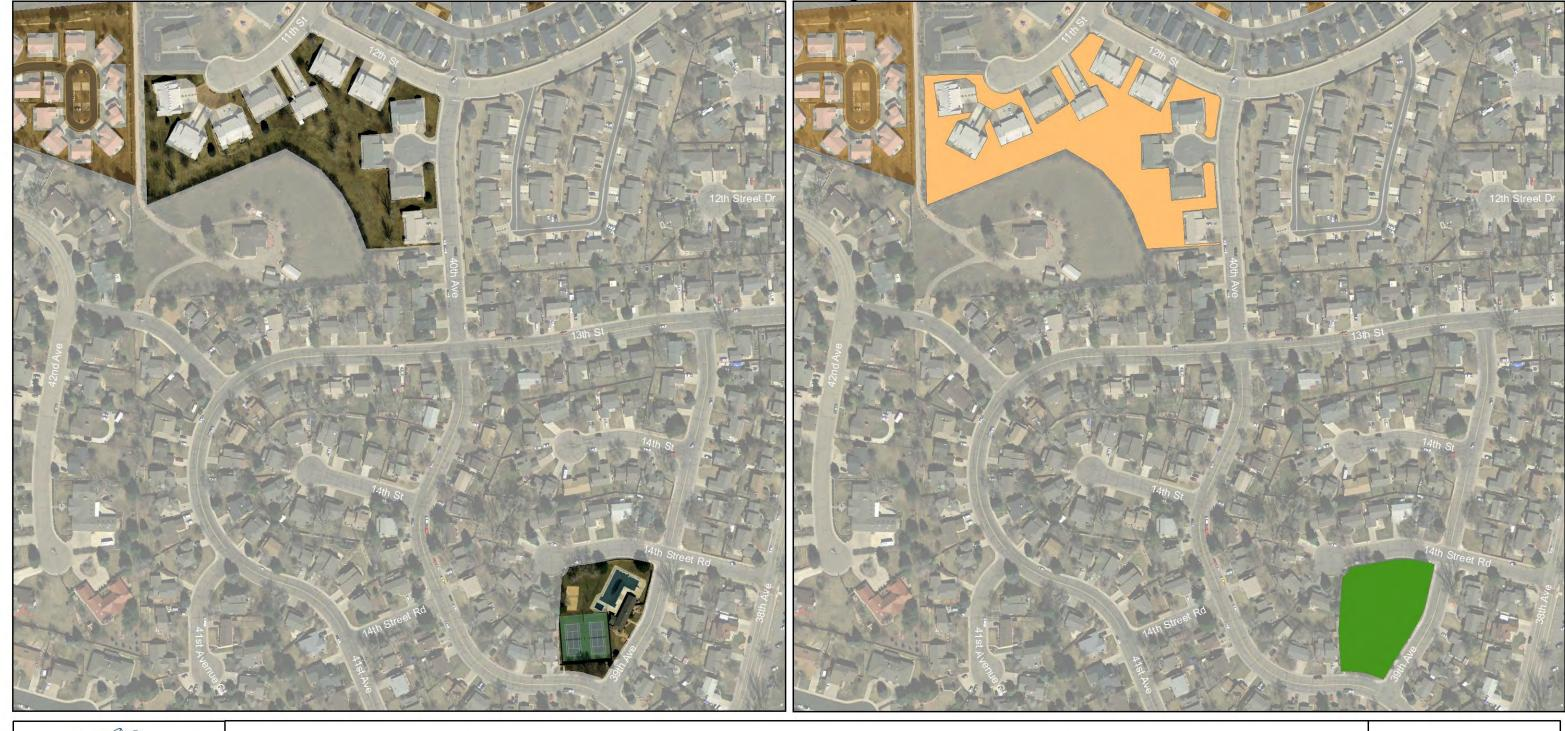
All planimetric data was digitized from aerial photographs dated 1987, 1992, 1995, 2000, and 2005. Updates are continual and data representations will change over time. This product is not necessarily accurate to engineering or surveying standards but does meet National Mapping Accuracy Standardds (NMAS). The information contained within this document is not intended to be used for the preperation of construction documents.






# Bittersweet Pointe Association and Bittersweet Swimming & Tennis Association


#### **Bittersweet**






Notes:
All planimetric data was digitized from aerial photographs dated 1987, 1992, 1995, 2000, and 2005. Updates are continual and data representations will change over time. This product is not necessarily accurate to engineering or surveying standards but does meet National Mapping Accuracy Standardds (NMAS). The information contained within this document is not intended to be used for the preperation of construction





Blue Jay Way of Greeley Association











Notes:

All planimetric data was digitized from aerial photographs dated 1987, 1992, 1995, 2000, and 2005. Updates are continual and data representations will change over time. This product is not necessarily accurate to engineering or surveying standards but does meet National Mapping Accuracy Standardds (NMAS). The information contained within this document is not intended to be used for the preperation of construction documents.





# **Boomerang Ranch Association**

# Boomerang Ranch









Notes

All planimetric data was digitized from aerial photographs dated 1987, 1992, 1995, 2000, and 2005. Updates are continual and data representations will change over time. This product is not necessarily accurate to engineering or surveying standards but does meet National Mapping Accuracy Standardds (NMAS). The information contained within this document is not intended to be used for the preperation of construction documents.





Cambridge Glen Owners Association

Cambridge Glen









Notes


All planimetric data was digitized from aerial photographs dated 1987, 1992, 1995, 2000, and 2005. Updates are continual and data representations will change over time. This product is not necessarily accurate to engineering or surveying standards but does meet National Mapping Accuracy Standardds (NMAS). The information contained within this document is not intended to be used for the preperation of construction documents.





#### Canberra Commons Owners Association


#### **Canberra Commons**








All planimetric data was digitized from aerial photographs dated 1987, 1992, 1995, 2000, and 2005. Updates are continual and data representations will change over time. This product is not necessarily accurate to engineering or surveying standards but does meet National Mapping Accuracy Standardds (NMAS). The information contained within this document is not intended to be used for the preperation of construction





#### Cedarwoods Homeowners Association

#### Cedarwoods









Notes

All planimetric data was digitized from aerial photographs dated 1987, 1992, 1995, 2000, and 2005. Updates are continual and data representations will change over time. This product is not necessarily accurate to engineering or surveying standards but does meet National Mapping Accuracy Standardds (NMAS). The information contained within this document is not intended to be used for the preperation of construction documents.





# Clover Creek Homeowners Association of Greeley

## **Clover Creek**









Notes:

All planimetric data was digitized from aerial photographs dated 1987, 1992, 1995, 2000, and 2005. Updates are continual and data representations will change over time. This product is not necessarily accurate to engineering or surveying standards but does meet National Mapping Accuracy Standardds (NMAS). The information contained within this document is not intended to be used for the preperation of construction documents.

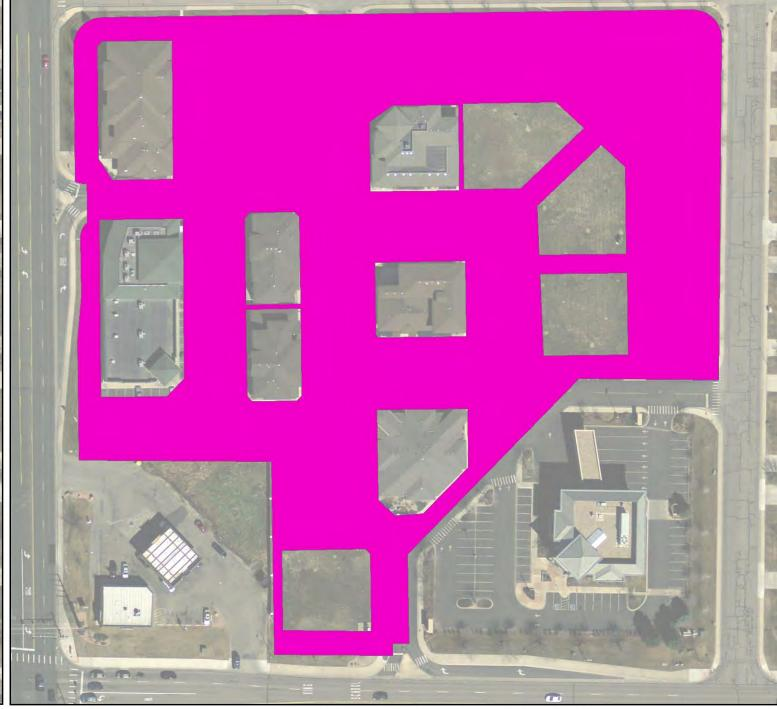




# College Green Office Park Owners Association Inc











Notes:

All planimetric data was digitized from aerial photographs dated 1987, 1992, 1995, 2000, and 2005. Updates are continual and data representations will change over time. This product is not necessarily accurate to engineering or surveying standards but does meet National Mapping Accuracy Standardds (NMAS). The information contained within this document is not intended to be used for the preperation of construction documents.





## **Cottonwood Creek Condos**


## **Cottonwood Creek**








All planimetric data was digitized from aerial photographs dated 1987, 1992, 1995, 2000, and 2005. Updates are continual dated 1987, 1992, 2000, and 2003. Opulates are commuta and data representations will change over time. This product is not necessarily accurate to engineering or surveying standards but does meet National Mapping Accuracy Standardds (NMAS). The information contained within this document is not intended to be used for the preparation of construction

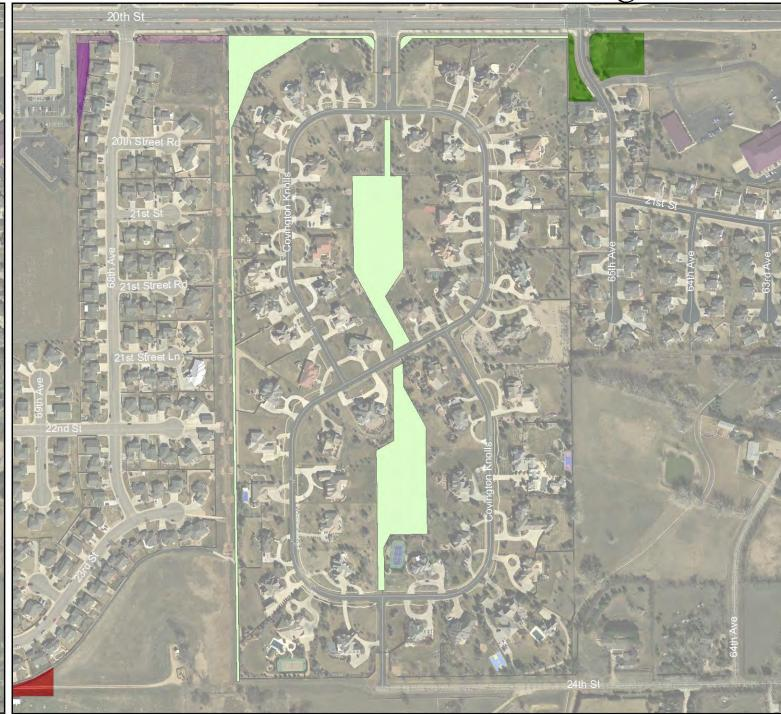




# **Covington Knolls Homeowners Association**

# **Covington Knolls**




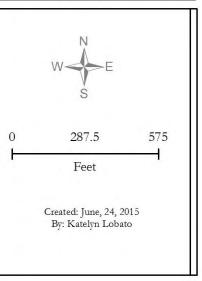




Notes

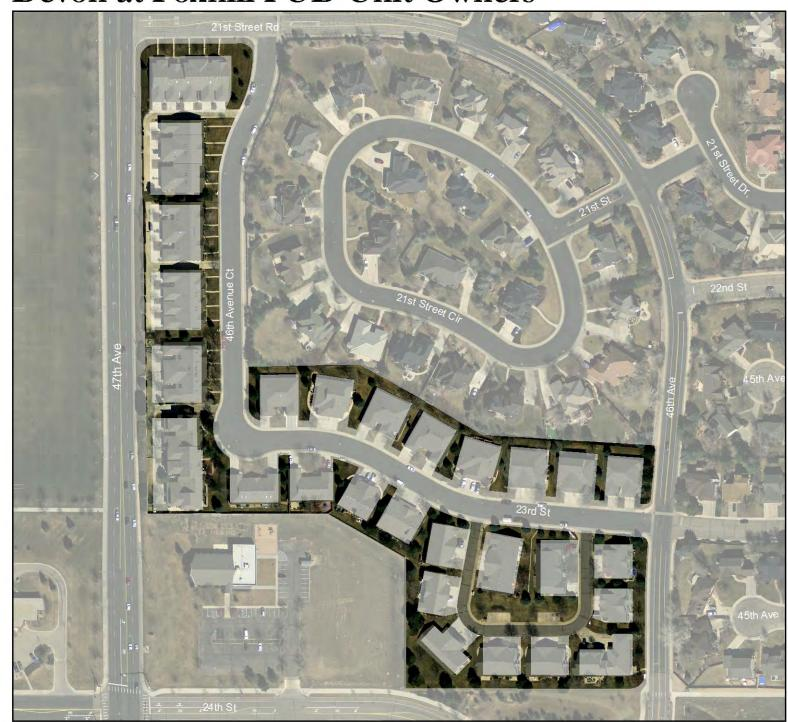
All planimetric data was digitized from aerial photographs dated 1987, 1992, 1995, 2000, and 2005. Updates are continual and data representations will change over time. This product is not necessarily accurate to engineering or surveying standards but does meet National Mapping Accuracy Standards (NMAS). The information contained within this document is not intended to be used for the preperation of construction documents.





#### Devon at Foxhill PUD Unit Owners

#### Devon at Foxhill









Notes:

All planimetric data was digitized from aerial photographs dated 1987, 1992, 1995, 2000, and 2005. Updates are continual and data representations will change over time. This product is not necessarily accurate to engineering or surveying standards but does meet National Mapping Accuracy Standardds (NMAS). The information contained within this document is not intended to be used for the preperation of construction documents.





**Dove Creek Community Association** 


## **Dove Creek**

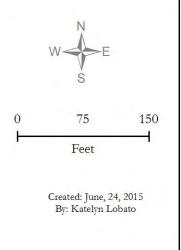






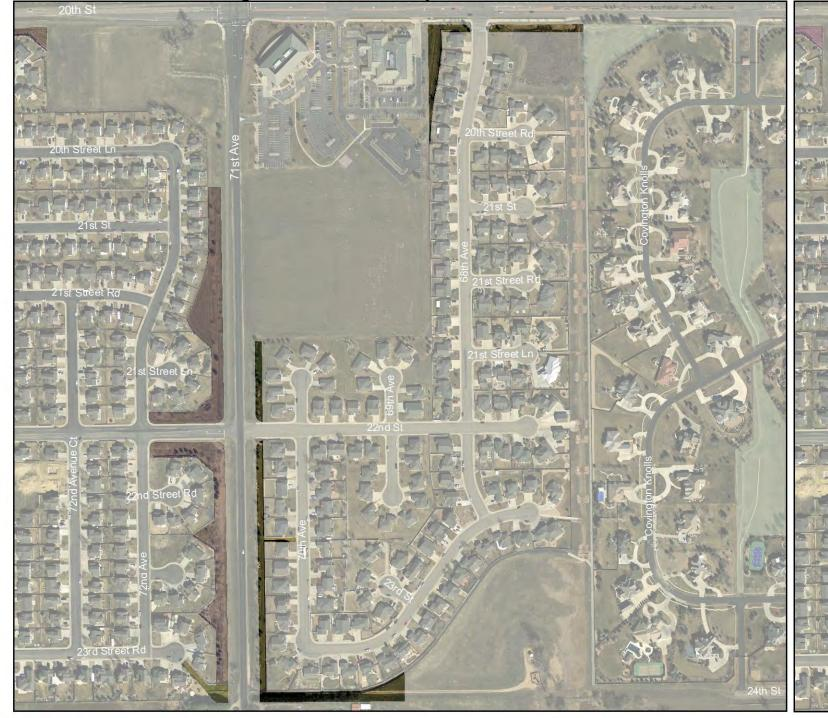
All planimetric data was digitized from aerial photographs dated 1987, 1992, 1995, 2000, and 2005. Updates are continual and data representations will change over time. This product is not necessarily accurate to engineering or surveying standards but does meet National Mapping Accuracy Standardds (NMAS). The information contained within this document is not intended to be used for the preparation of construction

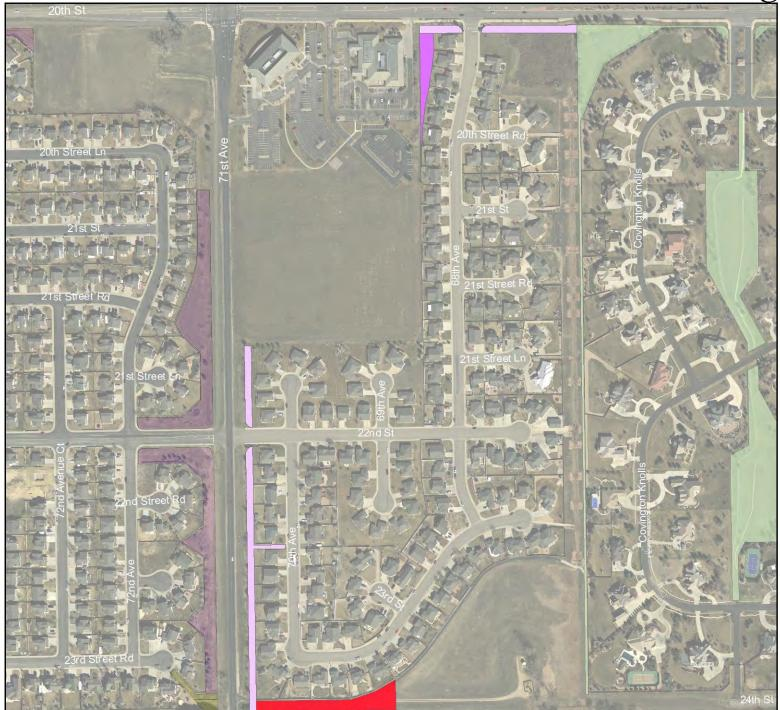




# **Drakes Crossing Community Association**

## **Drakes Crossing**









Notes:

All planimetric data was digitized from aerial photographs dated 1987, 1992, 1995, 2000, and 2005. Updates are continual and data representations will change over time. This product is not necessarily accurate to engineering or surveying standards but does meet National Mapping Accuracy Standardds (NMAS). The information contained within this document is not intended to be used for the preperation of construction documents.





# Eagle Ridge of Weld County Homeowners Association

## Homestead Heights









Notes:

All planimetric data was digitized from aerial photographs dated 1987, 1992, 1995, 2000, and 2005. Updates are continual and data representations will change over time. This product is not necessarily accurate to engineering or surveying standards but does meet National Mapping Accuracy Standardds (NMAS). The information contained within this document is not intended to be used for the preperation of construction documents.





#### **East Meadows Association Inc**

#### **East Meadows**









Notes

All planimetric data was digitized from aerial photographs dated 1987, 1992, 1995, 2000, and 2005. Updates are continual and data representations will change over time. This product is not necessarily accurate to engineering or surveying standards but does meet National Mapping Accuracy Standardds (NMAS). The information contained within this document is not intended to be used for the preperation of construction documents.





#### Fox Office Park Condo Association


#### Fox Hill Office Park Condos

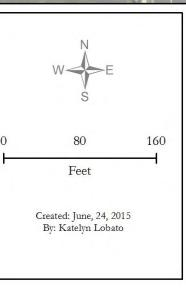






All planimetric data was digitized from aerial photographs dated 1987, 1992, 1995, 2000, and 2005. Updates are continual and data representations will change over time. This product is not necessarily accurate to engineering or surveying standards but does meet National Mapping Accuracy Standardds (NMAS). The information contained within this document is not intended to be used for the preperation of construction






#### Fox Run Business Park Owners Association and Fox Run Business Park Condo Association

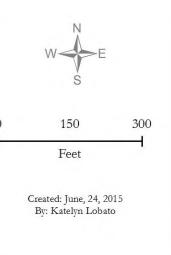
## Fox Run






All planimetric data was digitized from aerial photographs dated 1987, 1992, 1995, 2000, and 2005. Updates are continual and data representations will change over time. This product is not necessarily accurate to engineering or surveying standards but does meet National Mapping Accuracy Standardds (NMAS). The information contained within this document is not intended to be used for the preparation of construction





Gateway Estates 3rd FG Homeowners Association

**Gateway Estates** 









Notes:

All planimetric data was digitized from aerial photographs dated 1987, 1992, 1995, 2000, and 2005. Updates are continual and data representations will change over time. This product is not necessarily accurate to engineering or surveying standards but does meet National Mapping Accuracy Standardds (NMAS). The information contained within this document is not intended to be used for the preperation of construction documents.





# Gateway Lakes Homeowners Association Inc

## **Gateway Lakes**








Votes:

All planimetric data was digitized from aerial photographs dated 1987, 1992, 1995, 2000, and 2005. Updates are continual and data representations will change over time. This product is not necessarily accurate to engineering or surveying standards but does meet National Mapping Accuracy Standardds (NMAS). The information contained within this document is not intended to be used for the preperation of construction documents.









Highland Green Home Owners Association











Notes:

All planimetric data was digitized from aerial photographs dated 1987, 1992, 1995, 2000, and 2005. Updates are continual and data representations will change over time. This product is not necessarily accurate to engineering or surveying standards but does meet National Mapping Accuracy Standardds (NMAS). The information contained within this document is not intended to be used for the preperation of construction documents.





Beau Chateau Community Association

## Hiland Knolls









Notes:


All planimetric data was digitized from aerial photographs dated 1987, 1992, 1995, 2000, and 2005. Updates are continual and data representations will change over time. This product is not necessarily accurate to engineering or surveying standards but does meet National Mapping Accuracy Standardds (NMAS). The information contained within this document is not intended to be used for the preperation of construction documents.





# Kelly Farm Owners Association and Kelly Farm Pool & Raquet Association











All planimetric data was digitized from aerial photographs dated 1987, 1992, 1995, 2000, and 2005. Updates are continua and data representations will change over time. This product is not necessarily accurate to engineering or surveying standards but does meet National Mapping Accuracy Standards (NMAS). The information contained within this document is not intended to be used for the preparation of construction





## Koala Kourt 1st Minor Unit Owners

## Koala Kourt









Notes:

All planimetric data was digitized from aerial photographs dated 1987, 1992, 1995, 2000, and 2005. Updates are continual and data representations will change over time. This product is not necessarily accurate to engineering or surveying standards but does meet National Mapping Accuracy Standardds (NMAS). The information contained within this document is not intended to be used for the preperation of construction documents.





Lakemont Condo

Lakemont









Notes:

All planimetric data was digitized from aerial photographs dated 1987, 1992, 1995, 2000, and 2005. Updates are continual and data representations will change over time. This product is not necessarily accurate to engineering or surveying standards but does meet National Mapping Accuracy Standardds (NMAS). The information contained within this document is not intended to be used for the preperation of construction documents.





## Loma Linda Estates Community Association

#### Loma Linda Estates









Notes:


All planimetric data was digitized from aerial photographs dated 1987, 1992, 1995, 2000, and 2005. Updates are continual and data representations will change over time. This product is not necessarily accurate to engineering or surveying standards but does meet National Mapping Accuracy Standardds (NMAS). The information contained within this document is not intended to be used for the preperation of construction documents.





Mayfair Green Greeley Community Association











Notes:

All planimetric data was digitized from aerial photographs dated 1987, 1992, 1995, 2000, and 2005. Updates are continual and data representations will change over time. This product is not necessarily accurate to engineering or surveying standards but does meet National Mapping Accuracy Standardds (NMAS). The information contained within this document is not intended to be used for the preperation of construction documents.





# Meadows at Greeley Community Association Inc

## Meadows




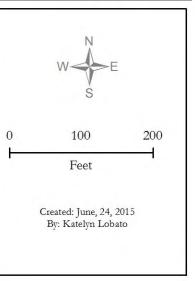




Notes


Notes:
All planimetric data was digitized from aerial photographs dated 1987, 1992, 1995, 2000, and 2005. Updates are continual and data representations will change over time. This product is not necessarily accurate to engineering or surveying standards but does meet National Mapping Accuracy Standards (NMAS). The information contained within this document is not intended to be used for the preperation of construction documents.






#### Midwest Plaza Condos

#### Midwest Plaza Condo




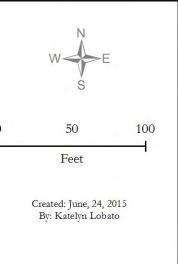




Notes

All planimetric data was digitized from aerial photographs dated 1987, 1992, 1995, 2000, and 2005. Updates are continual and data representations will change over time. This product is not necessarily accurate to engineering or surveying standards but does meet National Mapping Accuracy Standards (NMAS). The information contained within this document is not intended to be used for the preperation of construction documents.





# Mountain Shadows Homeowners Association of Greeley

#### **Mountain Shadows**









Notes

All planimetric data was digitized from aerial photographs dated 1987, 1992, 1995, 2000, and 2005. Updates are continual and data representations will change over time. This product is not necessarily accurate to engineering or surveying standards but does meet National Mapping Accuracy Standards (NMAS). The information contained within this document is not intended to be used for the preperation of construction documents.

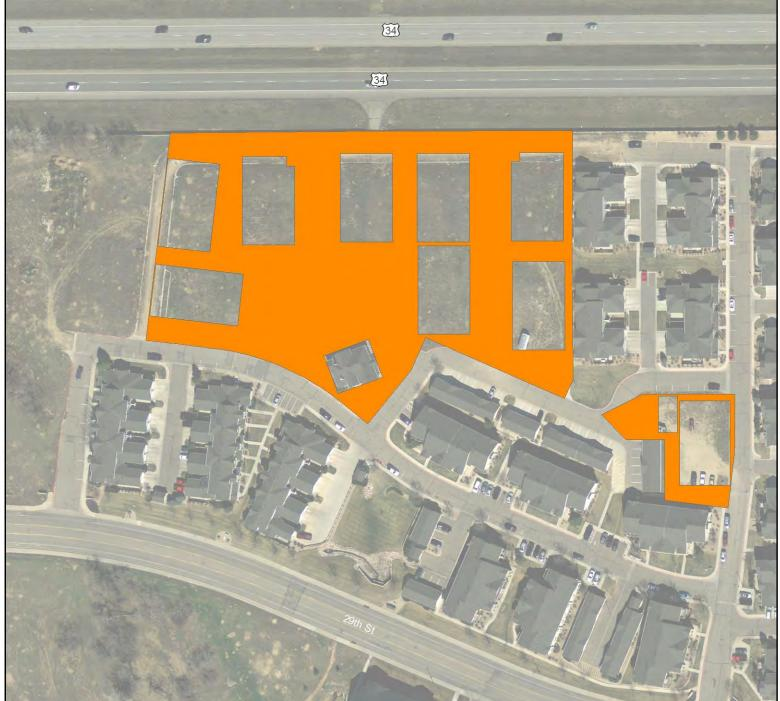




#### Mountain View Owner Association Inc


#### Mountain View at West T-Bone Ranch








Notes:
All planimetric data was digitized from aerial photographs dated 1987, 1992, 1995, 2000, and 2005. Updates are continual and data representations will change over time. This product is not necessarily accurate to engineering or surveying standards but does meet National Mapping Accuracy Standards (NMAS). The information contained within this document is not intended to be used for the preperation of construction

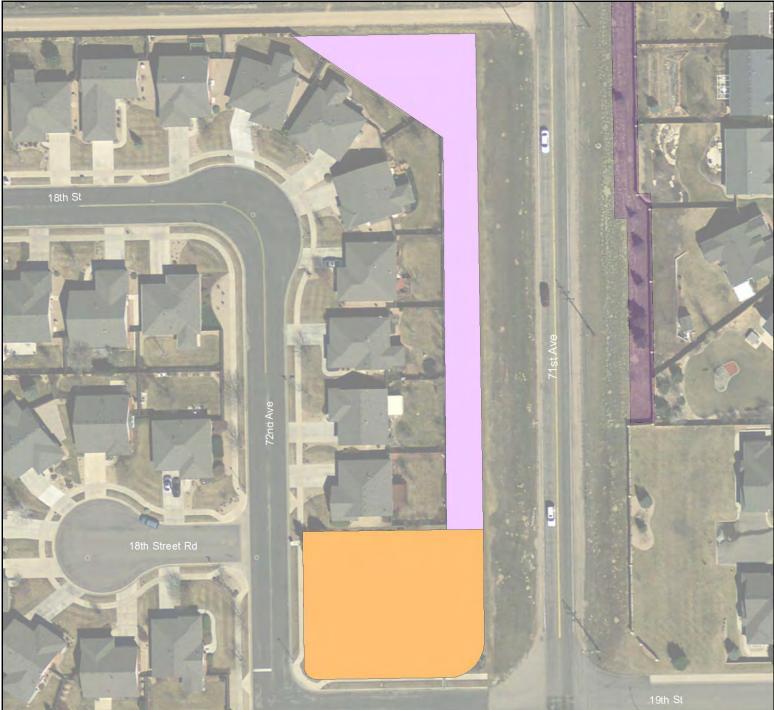




# Mountain Vista East Community Association

## Mountain Vista









Notes:

All planimetric data was digitized from aerial photographs dated 1987, 1992, 1995, 2000, and 2005. Updates are continual and data representations will change over time. This product is not necessarily accurate to engineering or surveying standards but does meet National Mapping Accuracy Standards (NMAS). The information contained within this document is not intended to be used for the preperation of construction documents.





### Mountain Vista Homeowners Association Inc

## Mountain Vista









Notes

All planimetric data was digitized from aerial photographs dated 1987, 1992, 1995, 2000, and 2005. Updates are continual and data representations will change over time. This product is not necessarily accurate to engineering or surveying standards but does meet National Mapping Accuracy Standardds (NMAS). The information contained within this document is not intended to be used for the preperation of construction documents.

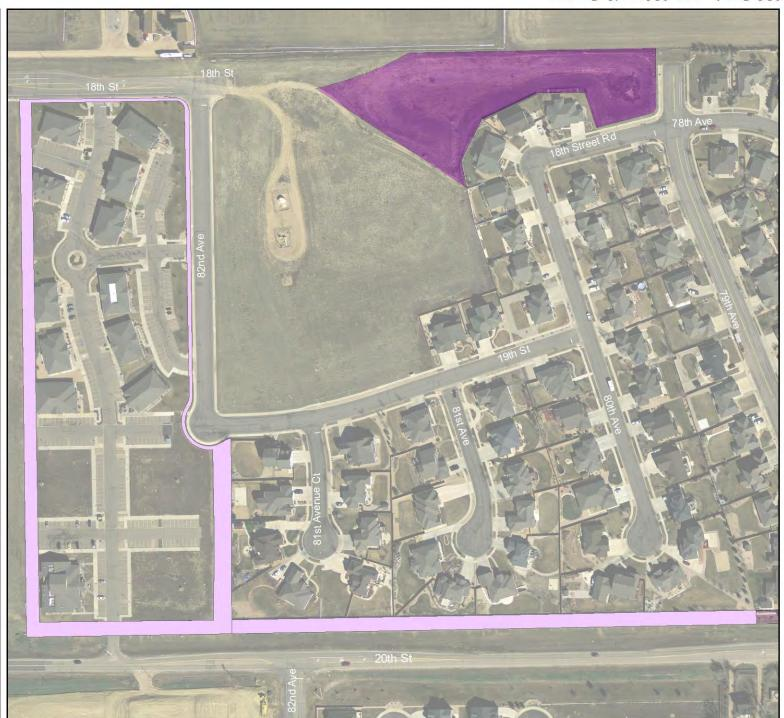




#### Mountain Vista Office Park Association

## Mountain Vista









Notes:

All planimetric data was digitized from aerial photographs dated 1987, 1992, 1995, 2000, and 2005. Updates are continual and data representations will change over time. This product is not necessarily accurate to engineering or surveying standards but does meet National Mapping Accuracy Standardds (NMAS). The information contained within this document is not intended to be used for the preperation of construction documents.





### Northview Homeowners Association Inc

#### Northview









Notes:


All planimetric data was digitized from aerial photographs dated 1987, 1992, 1995, 2000, and 2005. Updates are continual and data representations will change over time. This product is not necessarily accurate to engineering or surveying standards but does meet National Mapping Accuracy Standardds (NMAS). The information contained within this document is not intended to be used for the preperation of construction documents.

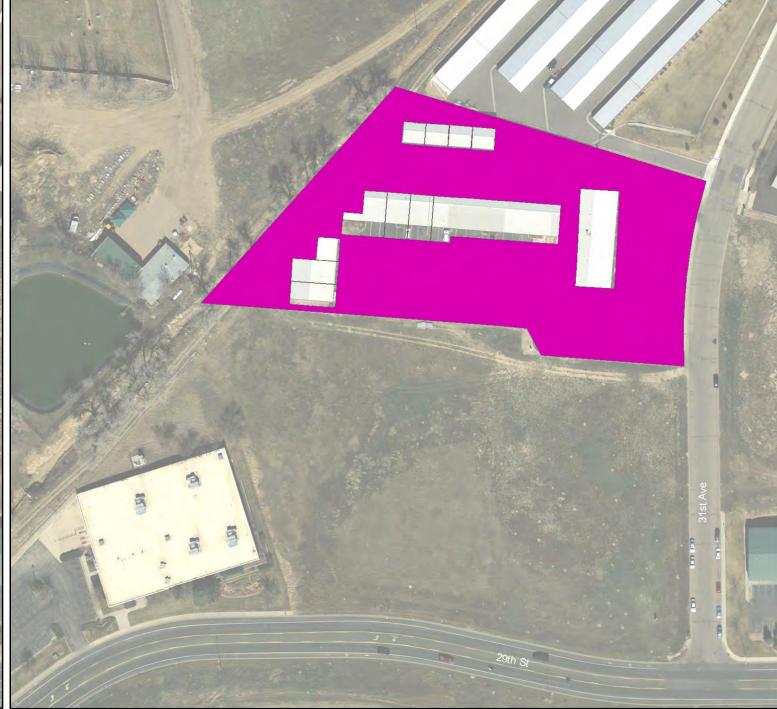




Oakridge Plaza Commercial Condos


Oakridge Plaza Commercial Condo

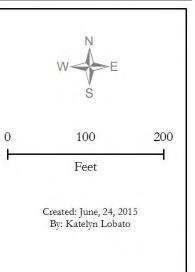






All planimetric data was digitized from aerial photographs dated 1987, 1992, 1995, 2000, and 2005. Updates are continua and data representations will change over time. This product is not necessarily accurate to engineering or surveying standards but does meet National Mapping Accuracy Standardds (NMAS). The information contained within this document is not intended to be used for the preparation of construction





## Orchards of Greeley

## Orchards of Greeley









Notes:

Notes:

All planimetric data was digitized from aerial photographs dated 1987, 1992, 1995, 2000, and 2005. Updates are continual and data representations will change over time. This product is not necessarily accurate to engineering or surveying standards but does meet National Mapping Accuracy Standards (NMAS). The information contained within this document is not intended to be used for the preperation of construction documents.

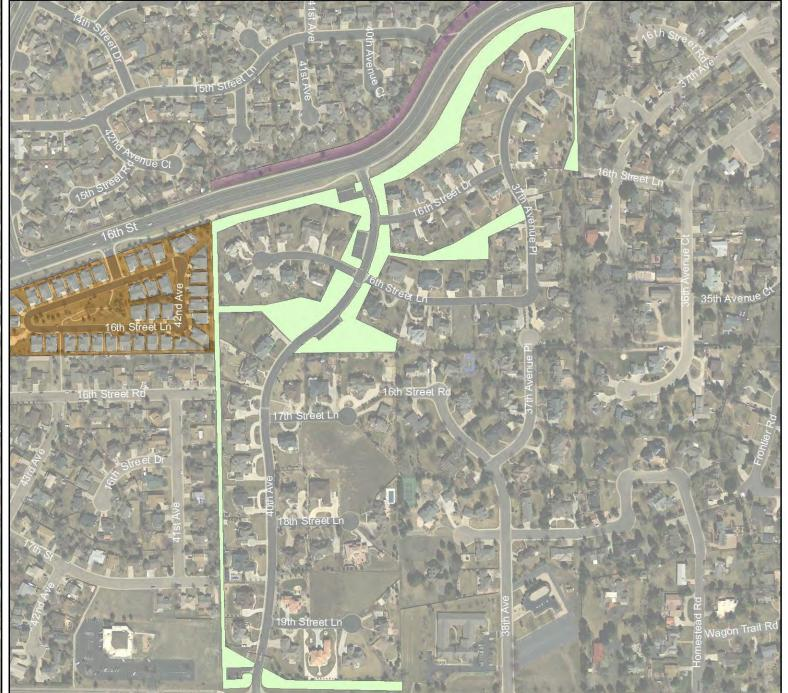




## Pine Ridge Estates Homeowners Association


## Pine Ridge Estates








Notes:
All planimetric data was digitized from aerial photographs dated 1987, 1992, 1995, 2000, and 2005. Updates are continual and data representations will change over time. This product is not necessarily accurate to engineering or surveying standards but does meet National Mapping Accuracy Standards (NMAS). The information contained within this document is not intended to be used for the preperation of construction document.






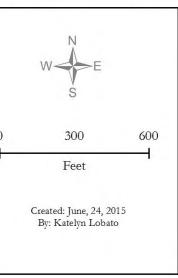
## Poudre River Ranch Community Association

#### Poudre River Ranch





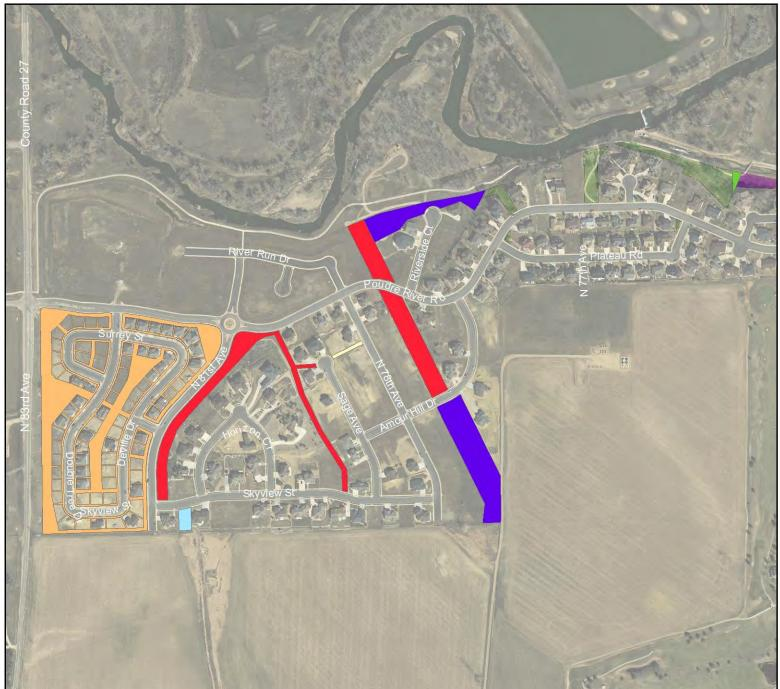




#### Poudre River Ranch Homeowners Association

#### Poudre River Ranch









Notes:

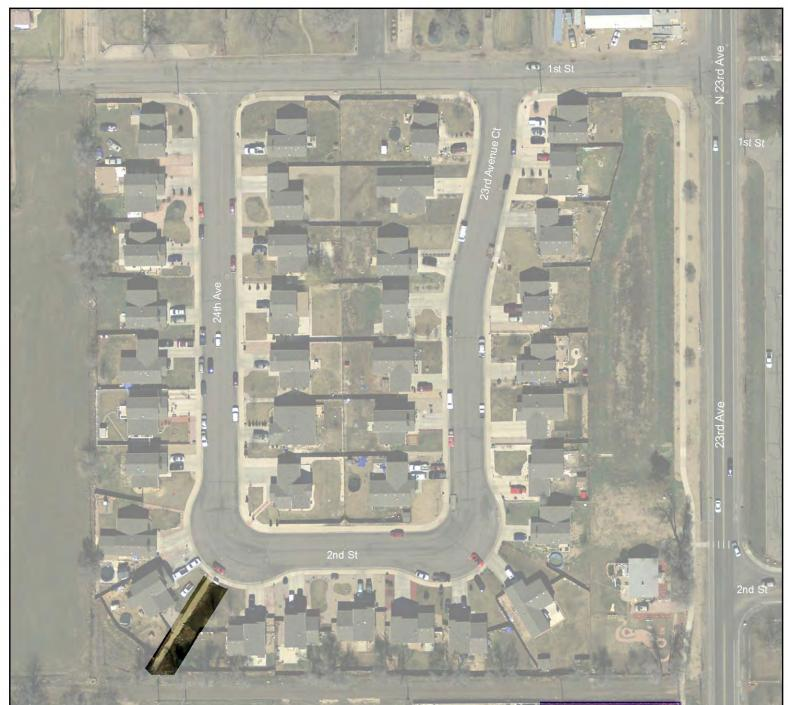
Notes:
All planimetric data was digitized from aerial photographs dated 1987, 1992, 1995, 2000, and 2005. Updates are continual and data representations will change over time. This product is not necessarily accurate to engineering or surveying standards but does meet National Mapping Accuracy Standards (NMAS). The information contained within this document is not intended to be used for the preperation of construction documents.

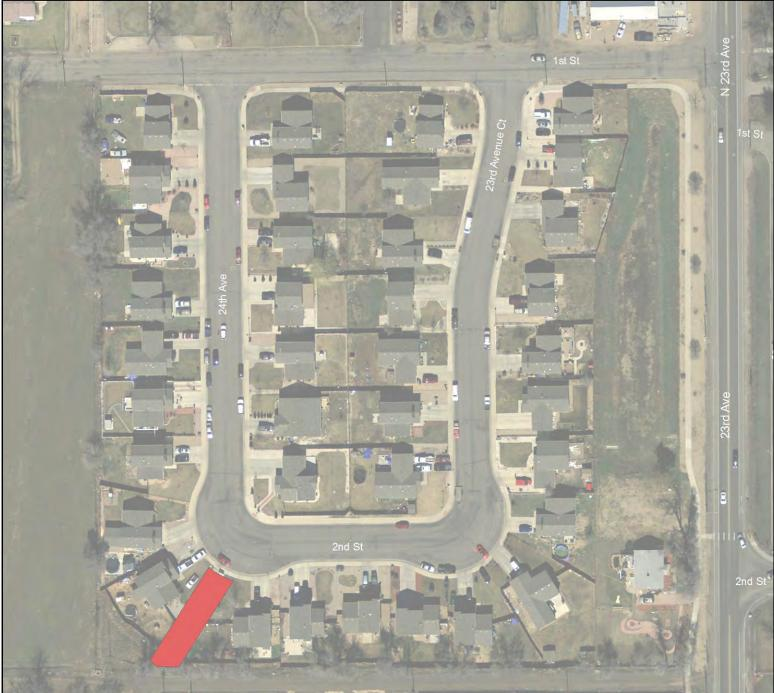




#### Prairieview Homeowners Association Inc


#### **Prairieview West**

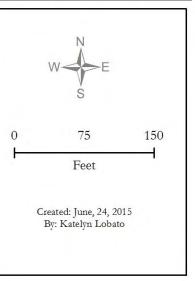






Notes:
All planimetric data was digitized from aerial photographs dated 1987, 1992, 1995, 2000, and 2005. Updates are continual and data representations will change over time. This product is not necessarily accurate to engineering or surveying standards but does meet National Mapping Accuracy Standardds (NMAS). The information contained within this document is not intended to be used for the preperation of construction documents.

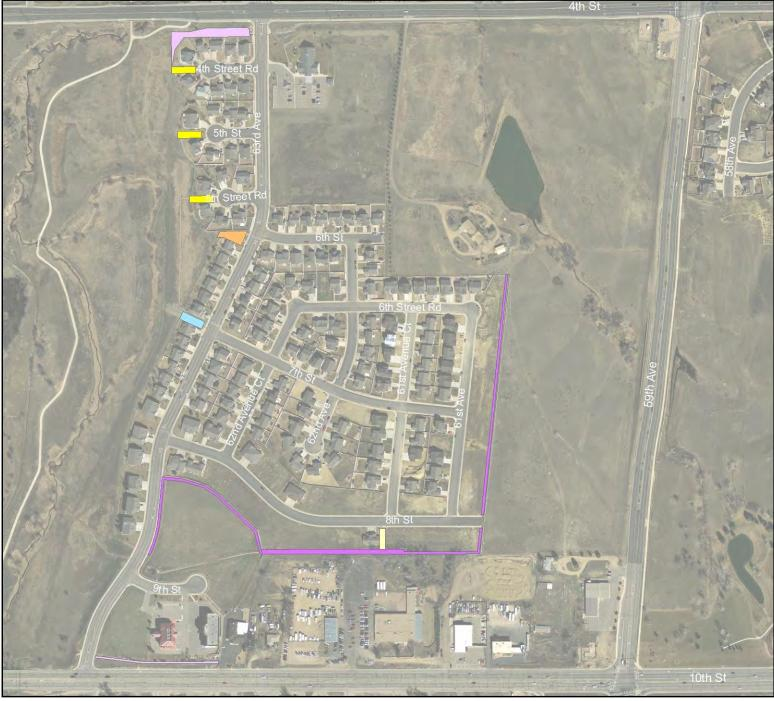




## **Pumpkin Ridge Association**

## Pumpkin Ridge




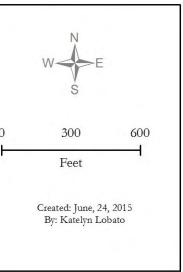




Notes:

All planimetric data was digitized from aerial photographs dated 1987, 1992, 1995, 2000, and 2005. Updates are continual and data representations will change over time. This product is not necessarily accurate to engineering or surveying standards but does meet National Mapping Accuracy Standardds (NMAS). The information contained within this document is not intended to be used for the preperation of construction documents.





## Rangeview Commons Townhomes Association Inc

## **Rangeview Commons**




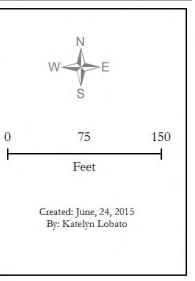




Notes:

All planimetric data was digitized from aerial photographs dated 1987, 1992, 1995, 2000, and 2005. Updates are continual and data representations will change over time. This product is not necessarily accurate to engineering or surveying standards but does meet National Mapping Accuracy Standardds (NMAS). The information contained within this document is not intended to be used for the preperation of construction documents.

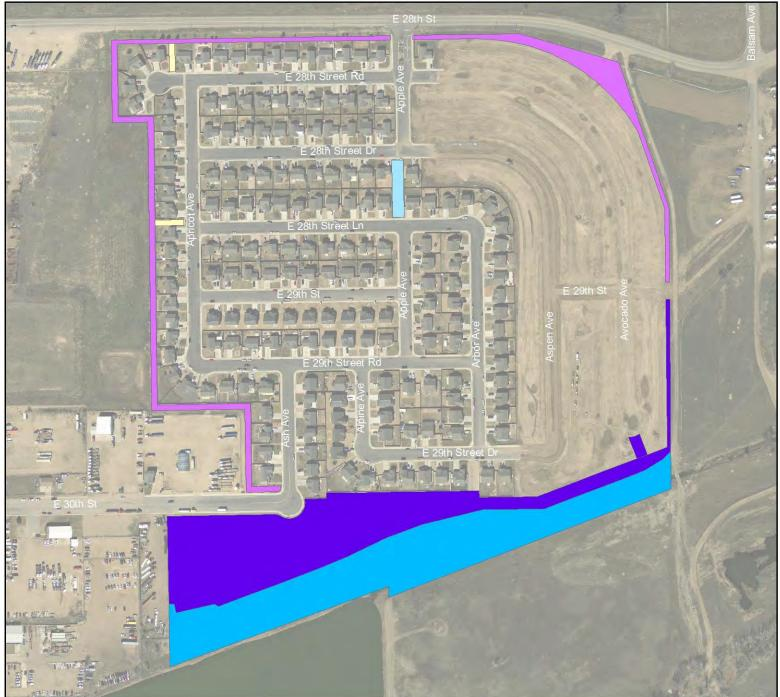




#### Riverview Farm Homeowners Association Inc

#### Riverview Farm









Notes:

All planimetric data was digitized from aerial photographs dated 1987, 1992, 1995, 2000, and 2005. Updates are continual and data representations will change over time. This product is not necessarily accurate to engineering or surveying standards but does meet National Mapping Accuracy Standardds (NMAS). The information contained within this document is not intended to be used for the preperation of construction documents.





#### St. Michaels Owners Association, St. Michaels Owners Association Inc, Paradise Village at St. Michaels, St. Michaels Town Square Association

## St. Michaels









Notes:

All planimetric data was digitized from aerial photographs dated 1987, 1992, 1995, 2000, and 2005. Updates are continual and data representations will change over time. This product is not necessarily accurate to engineering or surveying standards but does meet National Mapping Accuracy Standards (NMAS). The information contained within this document is not intended to be used for the preperation of construction document.






## **Stoney Brook Homeowners Association**


## **Stoney Brook**






All planimetric data was digitized from aerial photographs dated 1987, 1992, 1995, 2000, and 2005. Updates are continual and data representations will change over time. This product is not necessarily accurate to engineering or surveying standards but does meet National Mapping Accuracy Standardds (NMAS). The information contained within this document is not intended to be used for the preparation of construction





#### **Summer Park Condominium Association**


#### Summer Park








Notes:
All planimetric data was digitized from aerial photographs dated 1987, 1992, 1995, 2000, and 2005. Updates are continual and data representations will change over time. This product is not necessarily accurate to engineering or surveying standards but does meet National Mapping Accuracy Standardds (NMAS). The information contained within this document is not intended to be used for the preperation of construction decuments.





#### **Summit Condos Summit Condo**









Notes:

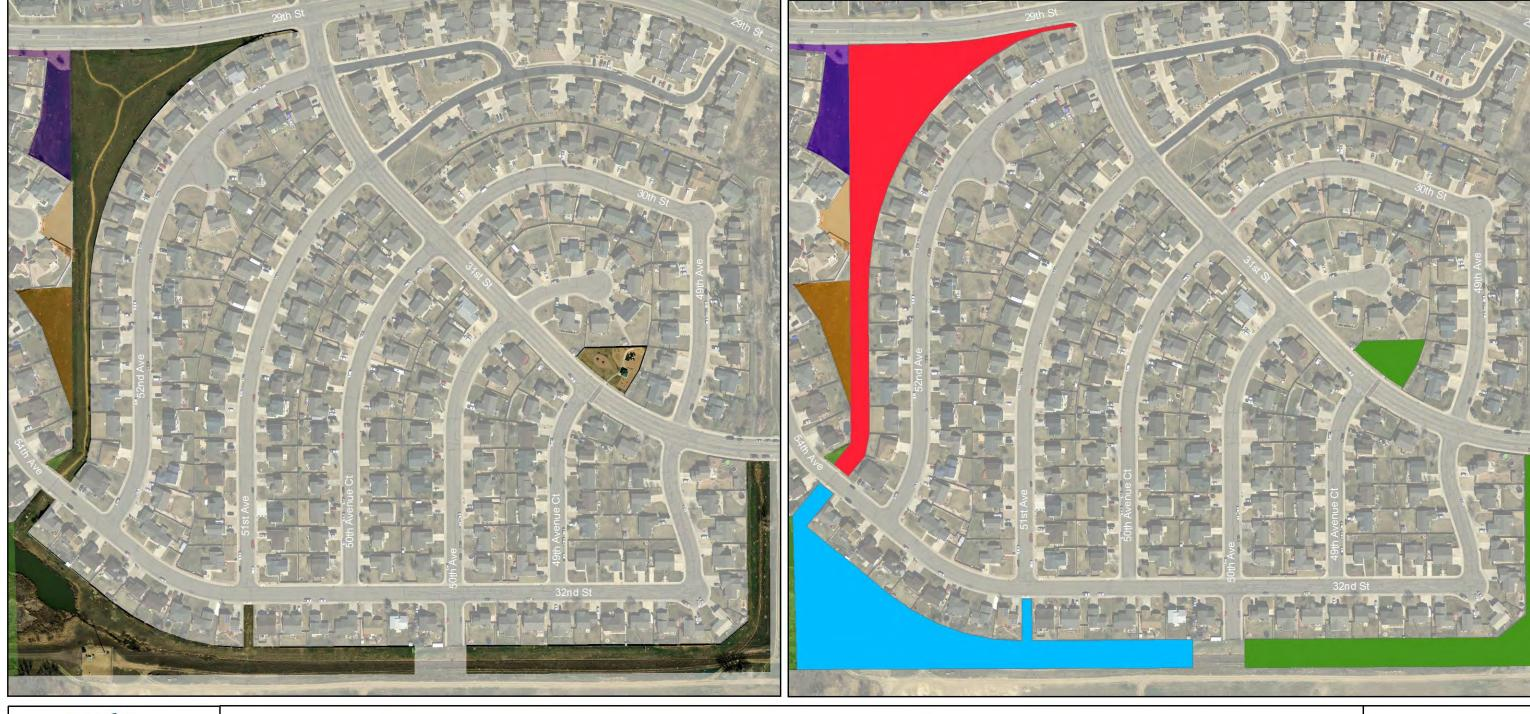
All planimetric data was digitized from aerial photographs dated 1987, 1992, 1995, 2000, and 2005. Updates are continual and data representations will change over time. This product is not necessarily accurate to engineering or surveying standards but does meet National Mapping Accuracy Standards (NMAS). The information contained within this document is not intended to be used for the preperation of construction documents.






#### T-Bone Ranch of Greeley Community Association and T-Bone Ranch of Greeley

#### **T-Bone Ranch**

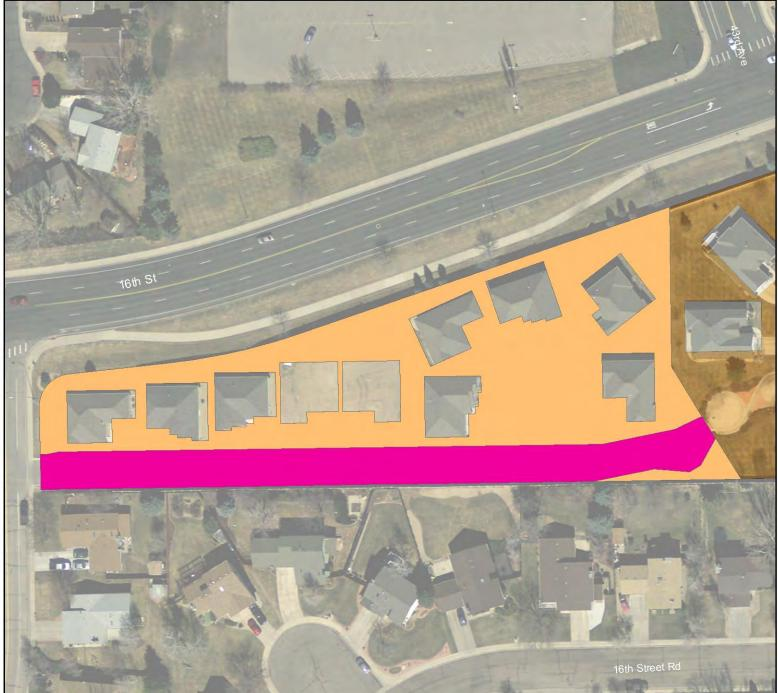




## **Terrace Green Greeley Community Association**


#### Terrace Green









Notes:
All planimetric data was digitized from aerial photographs dated 1987, 1992, 1995, 2000, and 2005. Updates are continual and data representations will change over time. This product is not necessarily accurate to engineering or surveying standards but does meet National Mapping Accuracy Standardds (NMAS). The information contained within this document is not intended to be used for the preparation of construction

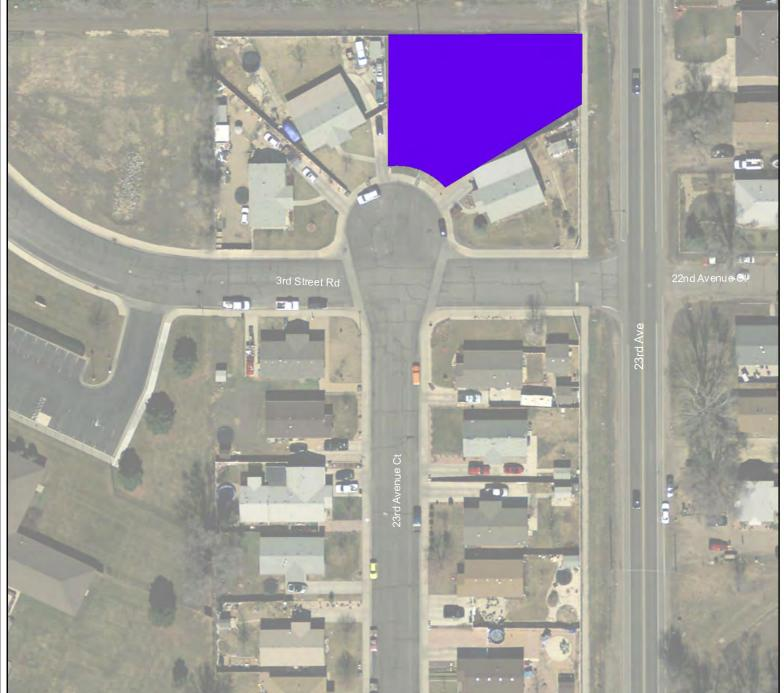




## Tiemann Village Community Association


## Tiemann Village

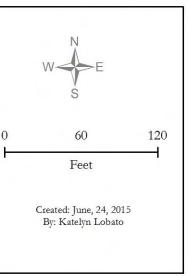






All planimetric data was digitized from aerial photographs dated 1987, 1992, 1995, 2000, and 2005. Updates are continual and data representations will change over time. This product is not necessarily accurate to engineering or surveying standards but does meet National Mapping Accuracy Standards (NMAS). The information contained within this document is not intended to be used for the preperation of construction





#### Ventana Villas Homeowners Association Inc

## Village Center Estates









Notes:

All planimetric data was digitized from aerial photographs dated 1987, 1992, 1995, 2000, and 2005. Updates are continual and data representations will change over time. This product is not necessarily accurate to engineering or surveying standards but does meet National Mapping Accuracy Standardds (NMAS). The information contained within this document is not intended to be used for the preperation of construction documents.





#### Villa Serena Homeowners Association Inc


#### Villa Serena






Notes:

All planimetric data was digitized from aerial photographs dated 1987, 1992, 1995, 2000, and 2005. Updates are continual and data representations will change over time. This product is not necessarily accurate to engineering or surveying standards but does meet National Mapping Accuracy Standards (NMAS). The information contained within this document is not intended to be used for the preperation of construction decument.





#### Ventana Villas Homeowners Association Inc

## Village Center Estates









Notes:

All planimetric data was digitized from aerial photographs dated 1987, 1992, 1995, 2000, and 2005. Updates are continual and data representations will change over time. This product is not necessarily accurate to engineering or surveying standards but does meet National Mapping Accuracy Standardds (NMAS). The information contained within this document is not intended to be used for the preperation of construction documents.





## Weaver Heights Association

## Weaver Heights









Notes:

Notes:
All planimetric data was digitized from aerial photographs dated 1987, 1992, 1995, 2000, and 2005. Updates are continual and data representations will change over time. This product is not necessarily accurate to engineering or surveying standards but does meet National Mapping Accuracy Standardds (NMAS). The information contained within this document is not intended to be used for the preperation of construction documents.

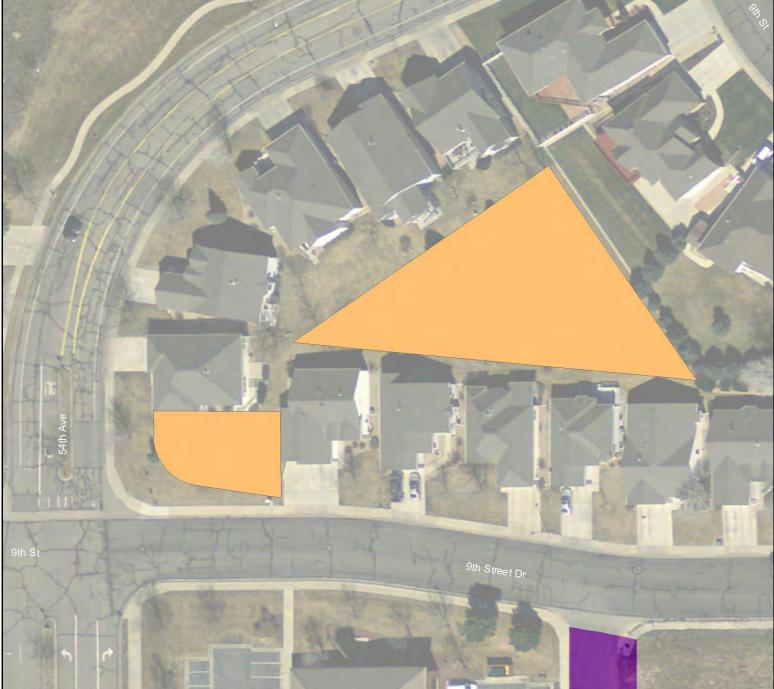




## Westgate of Greeley Community Association

#### West Point









Notes

All planimetric data was digitized from aerial photographs dated 1987, 1992, 1995, 2000, and 2005. Updates are continual and data representations will change over time. This product is not necessarily accurate to engineering or surveying standards but does meet National Mapping Accuracy Standardds (NMAS). The information contained within this document is not intended to be used for the preperation of construction documents.





## West Point Homeowners Association of Greeley and West Point Commerce Center Association

#### West Point









#### Notes

All planimetric data was digitized from aerial photographs dated 1987, 1992, 1995, 2000, and 2005. Updates are continual, and data representations will change over time. This product is not necessarily accurate to engineering or surveying standards but does meet National Mapping Accuracy Standards (NMAS). The information contained within this document is not intended to be used for the preperation of construction documents.





# Westridge Farms Community Association

#### **Allison Farms**









Notes:

All planimetric data was digitized from aerial photographs dated 1987, 1992, 1995, 2000, and 2005. Updates are continual and data representations will change over time. This product is not necessarily accurate to engineering or surveying standards but does meet National Mapping Accuracy Standards (NMAS). The information contained within this document is not intended to be used for the preperation of construction documents.





## Westridge Patio Homes Association and Westridge Village Homeowners Association

## Westridge Village









#### Notes

All planimetric data was digitized from aerial photographs dated 1987, 1992, 1995, 2000, and 2005. Updates are continual and data representations will change over time. This product is not necessarily accurate to engineering or surveying standards but does meet National Mapping Accuracy Standardds (NMAS). The information contained within this document is not intended to be used for the preperation of construction documents.

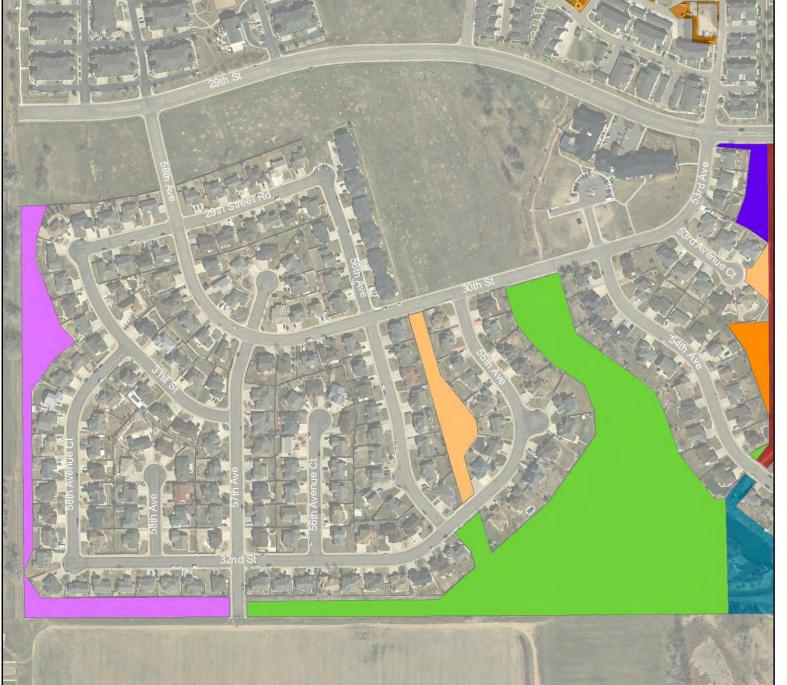




## West T-Bone Ranch Community Association

#### West T-Bone Ranch







Notes:

All planimetric data was digitized from aerial photographs dated 1987, 1992, 1995, 2000, and 2005. Updates are continual and data representations will change over time. This product is not necessarily accurate to engineering or surveying standards but does meet National Mapping Accuracy Standardds (NMAS). The information contained within this document is not intended to be used for the preperation of construction documents.

